Roadway Design Cross Sections Update

(Arterial Street (with 4 Lanes & 6 Lanes), Local Arterial Street, Parkway, Urban Boulevard, Neighbourhood Boulevard, Primary Collector, Collector Street with Parking One Side, Collector Street with Parking Both Sides, Activity Centre Street and Industrial Street with No Parking)

The cross-sections, design elements and intersection design details for the following roadways – Arterial Street (for 4-lanes and 6-lanes - 454.1008.057 and 454.1008.058 respectively), Local Arterial Street (454.1008.060), Parkway (454.1008.061), Urban Boulevard (454.1008.062), Neighbourhood Boulevard (454.1008.063), Primary Collector (454.1008.064), Collector Street with Parking One Side (454.1008.065), Collector Street with Parking Both Sides (454.1008.073), Activity Centre Street (454.1008.066) and Industrial Street with No Parking (454.1008.067) are included in the City of Calgary 2014 Design Guidelines for Subdivision Servicing (2014 DGSS) and are aligned with the City's Complete Streets Policy/Guide.

The roadway cross-sections mentioned above as designed do not allow for adequate spacing between the street light cable and public trees. Within the approved roadway cross-sections there has been conflict with public tree placement and street light cable alignment that has resulted in a less than expected quantity of public trees being installed in the public Road Right-of-Way. This conflicts with both City Policy and with development industry and public desire for well-treed streets. To resolve the conflict and allow for both public tree plantings and streetlight infrastructure the City is updating the cross sections for the above-mentioned roadways only. The overall Road Right-Of-Way for the cross sections mentioned above remain unchanged. This is an interim update in effect until the City updates the roadway design standards in the 2014 DGSS.

Updated Designs

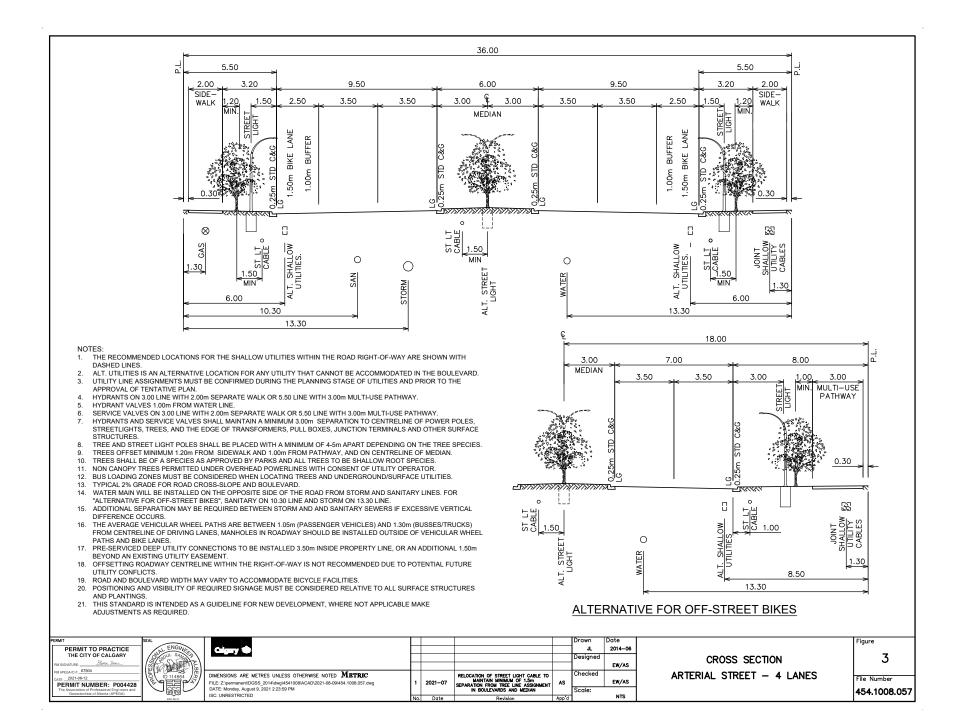
- Arterial Street with 4 Lanes (454.1008.057)
- Arterial Street with 6 Lanes (454.1008.058)
- Local Arterial Street (454.1008.060)
- Parkway (454.1008.061)
- Urban Boulevard (454.1008.062)
- Neighbourhood Boulevard (454.1008.063)
- Primary Collector (454.1008.064)
- Collector Street with Parking One Side (454.1008.065)
- Activity Centre Street (454.1008.066)
- Industrial Street with No Parking (454.1008.067)
- Collector Street with Parking Both Sides (454.1008.073)

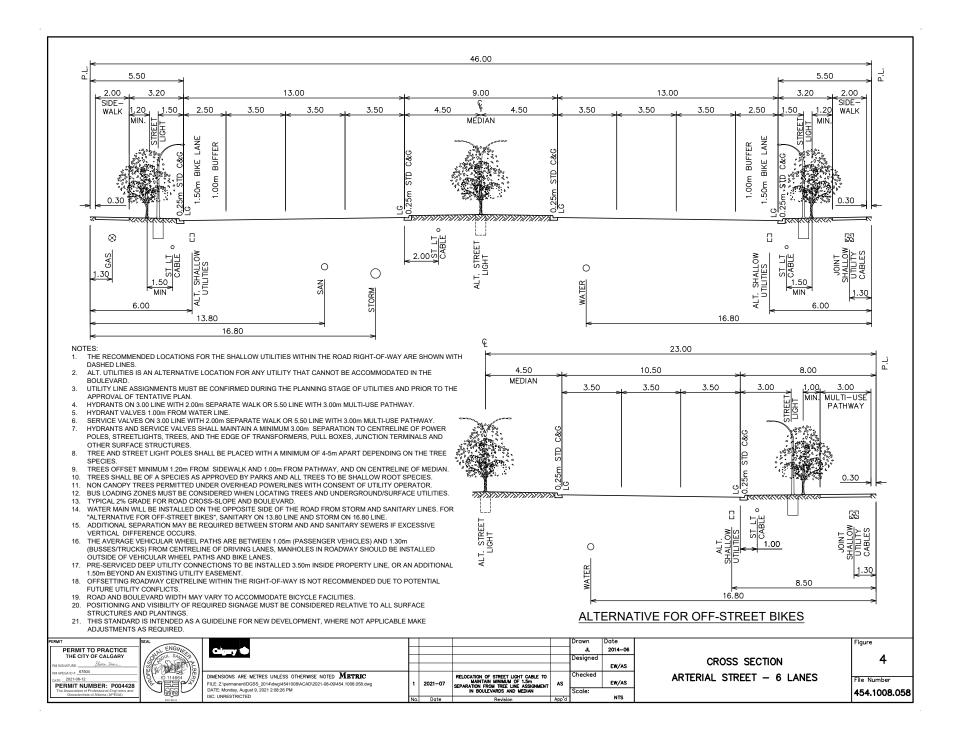


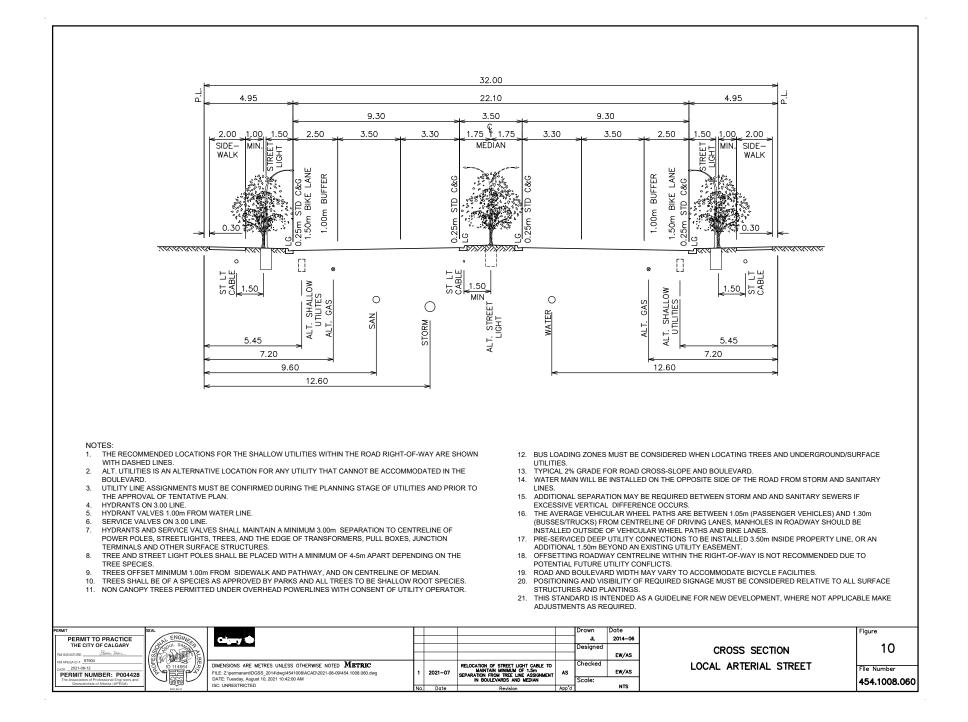
The above updated designs will replace the existing roadways cross-sections (Arterial Street – 4 lanes and 6 lanes, Local Arterial Street, Parkway, Urban Boulevard, Neighbourhood Boulevard, Primary Collector, Collector Street with Parking One Side, Collector Street with Parking Both Sides, Activity Centre Street, and Industrial Street with No Parking) effective September 1, 2021. There may be a transition time for these updated cross-sections to be applied to subdivision plans in progress. A Tentative Plan/Landscape Plan that is submitted after September 1, 2021 (and was part of an Outline Plan approved prior to September 1, 2021) must conform to the new design configuration for the roadways mentioned above.

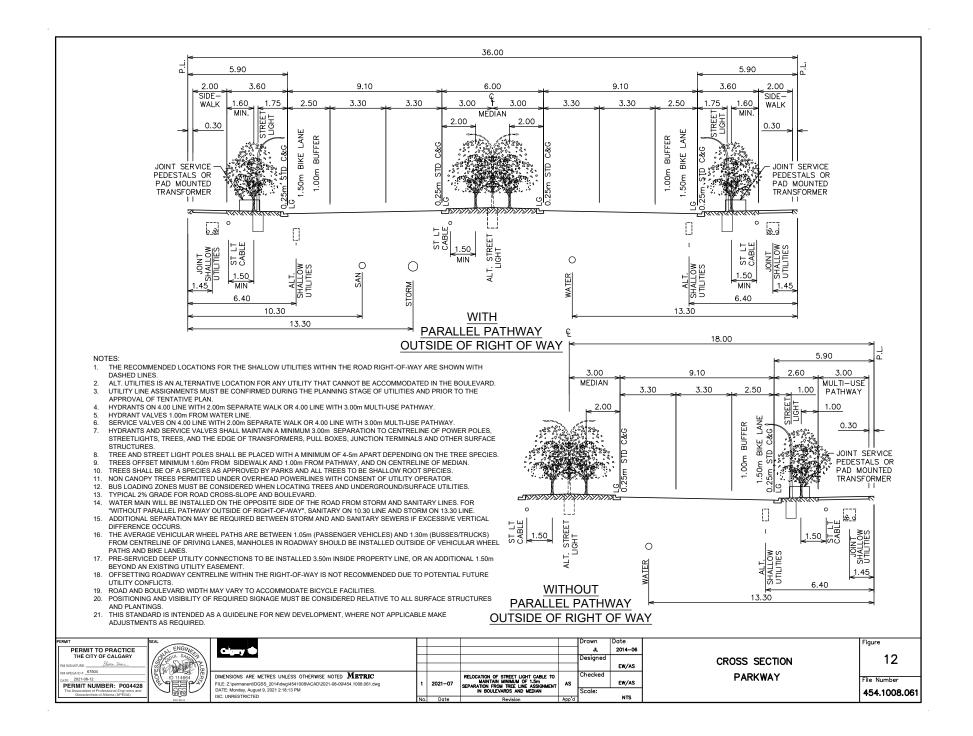
If you have any questions regarding this update, please contact:

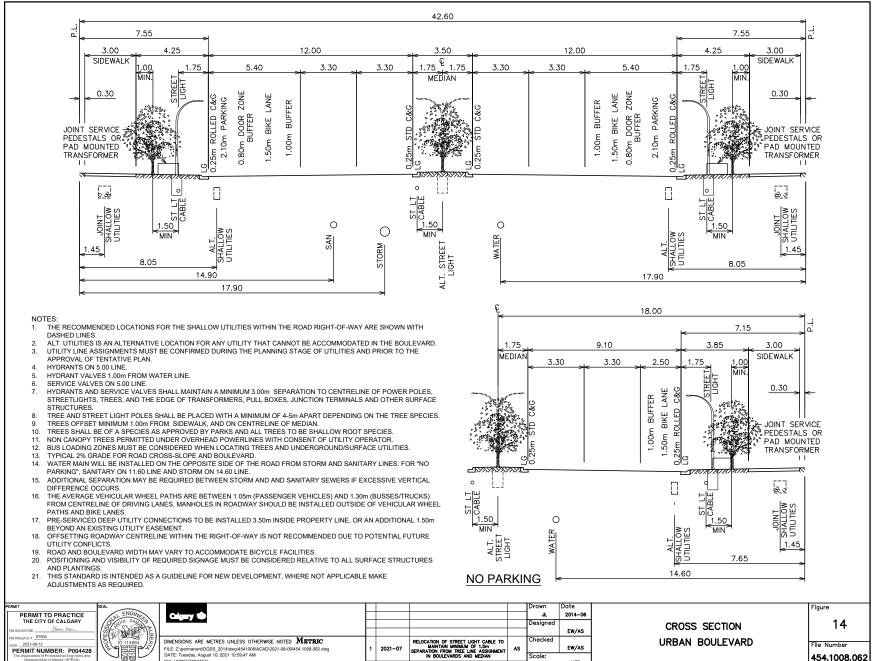
Abdul Samad, M.Eng., P.Eng. Projects Coordinator, Liveable Streets Division Complete Streets Program Lead Transportation Planning, The City of Calgary abdul.samad@calgary.ca











2021-07

Dat

AS

Rev

Scale:

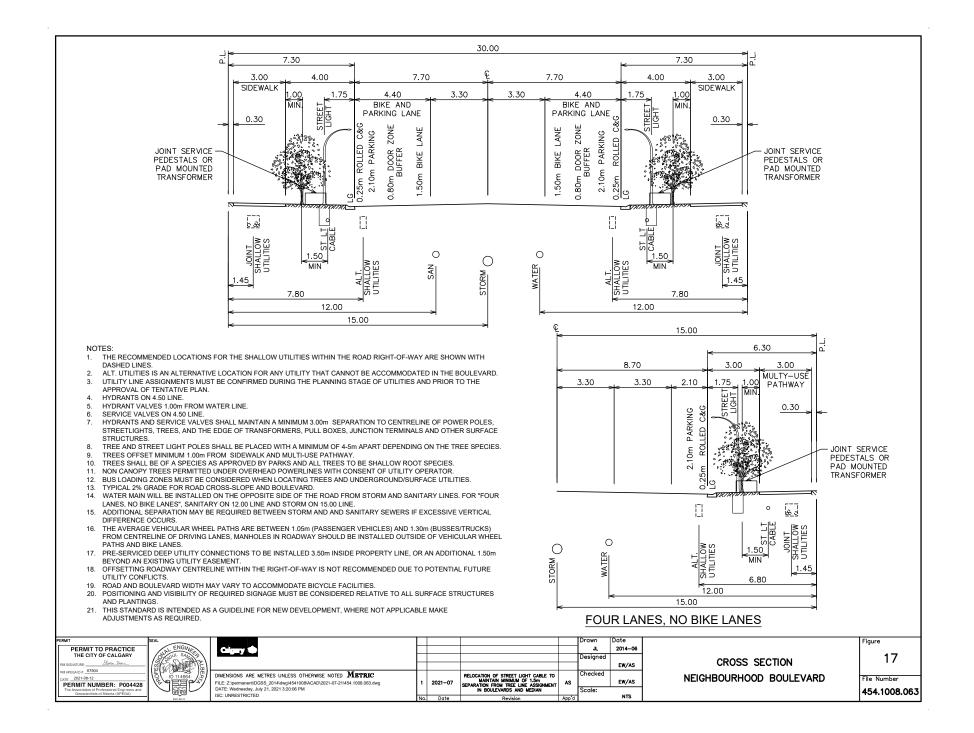
EW/AS

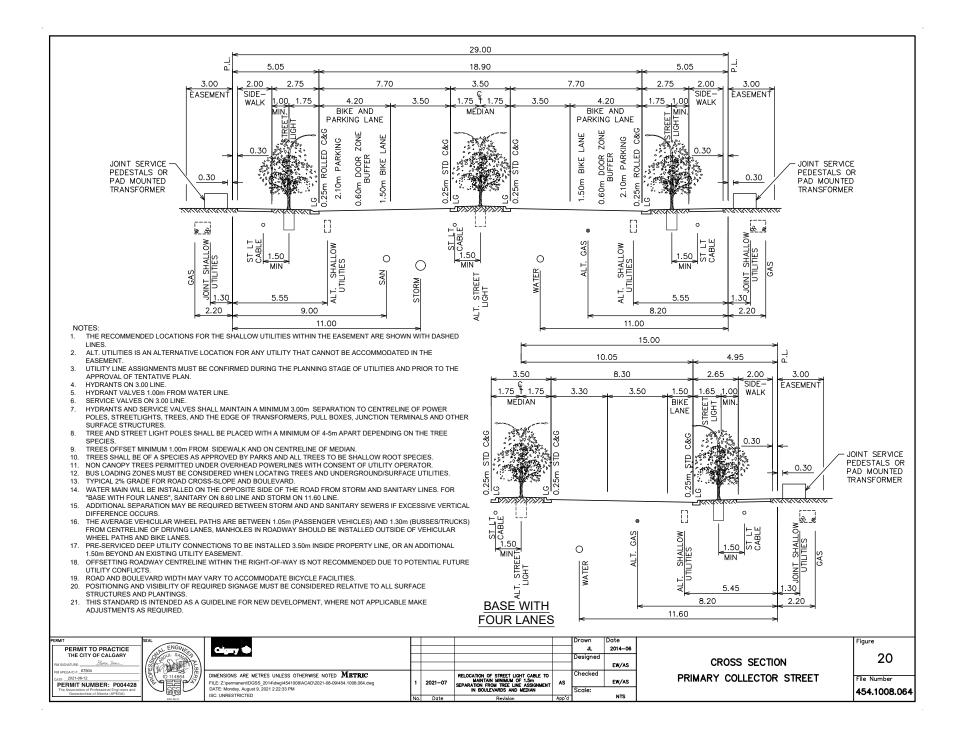
NTS

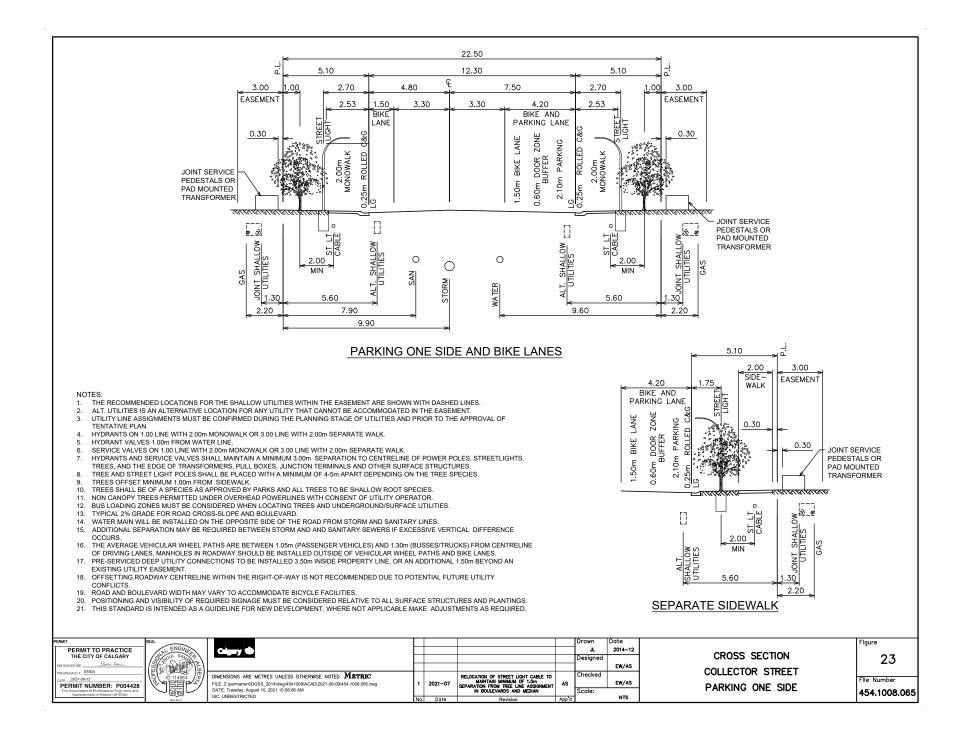
FILE: Z:/permanent/DGSS_2014/dwg)4541008/ACAD/2021-08-09/454.1008.062.dwg DATE: Tuesdy, August 10, 2021 10:59:47 AM ISC: UNRESTRICTED

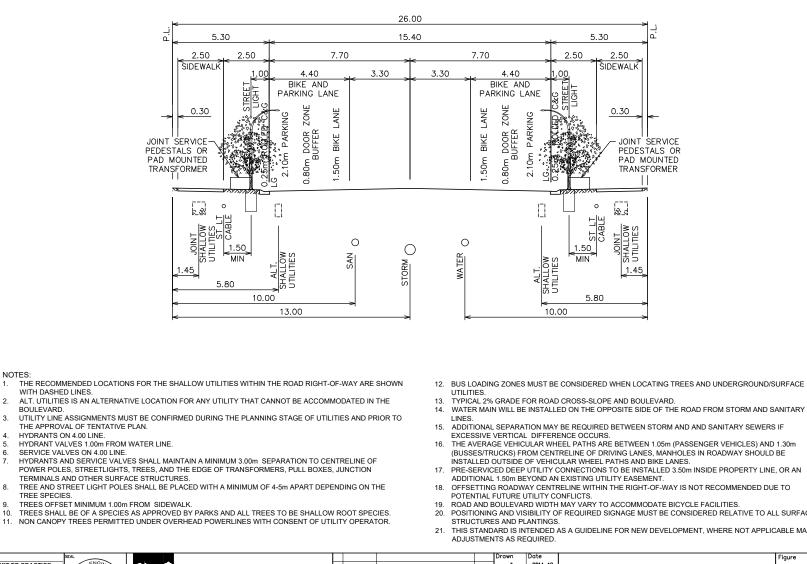
PERMIT NUMBER: P004428

File Number 454.1008.062





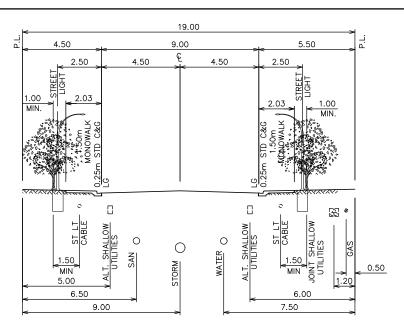




PERMIT	SEAL						Drawn	Date		Figure
PERMIT TO PRACTICE	AL ENGINE	Cileny 🔁					JL	2014-12		
THE CITY OF CALGARY	State UL SAME						Designed			31
RM SIGNATURE: BULK, BUKK								EW/AS	CROSS SECTION	
2021-08-12		DIMENSIONS ARE METRES UNLESS OTHERWISE NOTED METRIC			RELOCATION OF STREET LIGHT CABLE TO		Checked		ACTIVITY CENTRE STREET	File Number
PERMIT NUMBER: P004428	18/9E3P/3/	FILE: Z:\permanent\DGSS_2014\dwg\4541008\ACAD\2021-07-21\454.1008.066.dwg	1	2021-07	MAINTAIN MINIMUM OF 1.5m SEPARATION FROM TREE LINE ASSIGNMENT	AS		EW/AS	ACTIVITY CENTRE STREET	rile Number
The Association of Professional Engineers and Geoscientists of Alberta (APEGA)		DATE: Wednesday, July 21, 2021 3:23:05 PM			IN BOULEVARDS AND MEDIAN		Scale:			454.1008.066
Geoscientists of Alberta (APEGA)	2001-08-12	ISC: UNRESTRICTED	No	. Date	Revision	App d		NTS		101.1000.000

NOTES

- 1.
- ALT. UTILITIES IS AN ALTERNATIVE LOCATION FOR ANY UTILITY THAT CANNOT BE ACCOMMODATED IN THE 2.
- UTILITY LINE ASSIGNMENTS MUST BE CONFIRMED DURING THE PLANNING STAGE OF UTILITIES AND PRIOR TO 3
- 4.
- 5.
- 6.
- 7. POWER POLES, STREETLIGHTS, TREES, AND THE EDGE OF TRANSFORMERS, PULL BOXES, JUNCTION
- 8.
- 10.
- 20. POSITIONING AND VISIBILITY OF REQUIRED SIGNAGE MUST BE CONSIDERED RELATIVE TO ALL SURFACE
- THIS STANDARD IS INTENDED AS A GUIDELINE FOR NEW DEVELOPMENT, WHERE NOT APPLICABLE MAKE



4.50

BASE WITH

OVERHEAD POWER POLE

(POWER & COMMUNICATIONS)

~~

2.00

VAVAVAV

\$ <u>5</u>

1.20 J

GAS

0.50

UTILITES

NOTES:

- 1. THE RECOMMENDED LOCATIONS FOR THE SHALLOW UTILITIES WITHIN THE ROAD RIGHT-OF-WAY ARE SHOWN WITH DASHED LINES.
- 2 ALT. UTILITIES IS AN ALTERNATIVE LOCATION FOR ANY UTILITY THAT CANNOT BE ACCOMMODATED IN THE BOULEVARD. 3. UTILITY LINE ASSIGNMENTS MUST BE CONFIRMED DURING THE PLANNING STAGE OF UTILITIES AND PRIOR TO THE
- APPROVAL OF TENTATIVE PLAN.
- 4. HYDRANTS ON 2.00 LINE.
- 5. HYDRANT VALVES 1.00m FROM WATER LINE.
- 6. SERVICE VALVES ON 2.00 LINE.
- HYDRANTS AND SERVICE VALVES SHALL MAINTAIN A MINIMUM 3.00m SEPARATION TO CENTRELINE OF POWER POLES, STREETLIGHTS, TREES, AND THE EDGE OF TRANSFORMERS, PULL BOXES, JUNCTION TERMINALS AND OTHER SURFACE STRUCTURES.
- 8. TREE AND STREET LIGHT POLES SHALL BE PLACED WITH A MINIMUM OF 4-5m APART DEPENDING ON THE TREE SPECIES.
- 9. TREES OFFSET MINIMUM 1.00m FROM SIDEWALK.
- 10. TREES SHALL BE OF A SPECIES AS APPROVED BY PARKS AND ALL TREES TO BE SHALLOW ROOT SPECIES.
- 11. NON CANOPY TREES PERMITTED UNDER OVERHEAD POWERLINES WITH CONSENT OF UTILITY OPERATOR.
- 12. BUS LOADING ZONES MUST BE CONSIDERED WHEN LOCATING TREES AND UNDERGROUND/SURFACE UTILITIES.
- TYPICAL 2% GRADE FOR ROAD CROSS-SLOPE AND BOULEVARD.
- WATER MAIN WILL BE INSTALLED ON THE OPPOSITE SIDE OF THE ROAD FROM STORM AND SANITARY LINES.
- ADDITIONAL SEPARATION MAY BE REQUIRED BETWEEN STORM AND AND SANITARY SEWERS IF EXCESSIVE VERTICAL DIFFERENCE OCCURS.
- THE AVERAGE VEHICULAR WHEEL PATHS ARE BETWEEN 1.05m (PASSENGER VEHICLES) AND 1.30m (BUSSES/TRUCKS) FROM CENTRELINE OF DRIVING LANES, MANHOLES IN ROADWAY SHOULD BE INSTALLED OUTSIDE OF VEHICULAR WHEEL PATHS AND BIKE LANES.
- PRE-SERVICED DEEP UTILITY CONNECTIONS TO BE INSTALLED 3.50m INSIDE PROPERTY LINE, OR AN ADDITIONAL 1.50m BEYOND AN EXISTING UTILITY EASEMENT.
- OFFSETTING ROADWAY CENTRELINE WITHIN THE RIGHT-OF-WAY IS NOT RECOMMENDED DUE TO POTENTIAL FUTURE UTILITY CONFLICTS.
- ROAD AND BOULEVARD WIDTH MAY VARY TO ACCOMMODATE BICYCLE FACILITIES.
- 20. POSITIONING AND VISIBILITY OF REQUIRED SIGNAGE MUST BE CONSIDERED RELATIVE TO ALL SURFACE STRUCTURES AND PLANTINGS.
- THIS STANDARD IS INTENDED AS A GUIDELINE FOR NEW DEVELOPMENT, WHERE NOT APPLICABLE MAKE ADJUSTMENTS AS REQUIRED.

										-
PERMIT	SEAL						Drawn	Date		Figure
PERMIT TO PRACTICE	AL ENGINE	Colorry (d)					JL	2014-12		
THE CITY OF CALGARY	Stand L Salar						Designed		CROSS SECTION	32
RM SIGNATURE:	1 Store Marchel							EW/AS	INDUSTRIAL STREET	02
RM APEGA ID #: 67504		DIMENSIONS ARE METRES UNLESS OTHERWISE NOTED METRIC			RELOCATION OF STREET LIGHT CABLE TO		Checked			
DATE: 2021-08-12 PERMIT NUMBER: P004428		FILE: Z:\permanent\DGSS 2014\dwg\4541008\ACAD\2021-07-21\454.1008.067.dwg	11	2021-07	MAINTAIN MINIMUM OF 1.5m SEPARATION FROM TREE LINE ASSIGNMENT	AS		EW/AS	NO PARKING	File Number
The Association of Professional Engineers and Geoscientists of Alberta (APEGA)		DATE: Wednesday, July 21, 2021 3:24:01 PM			IN BOULEVARDS AND MEDIAN		Scale:			454.1008.067
Geoscientistis of Alberta (APEGA)	202109-12	ISC: UNRESTRICTED	No). Date	Revision	App'd		NTS		+0+.1000.007

